Restoration of the Belvedere April 2017

Aller Street



國家藝





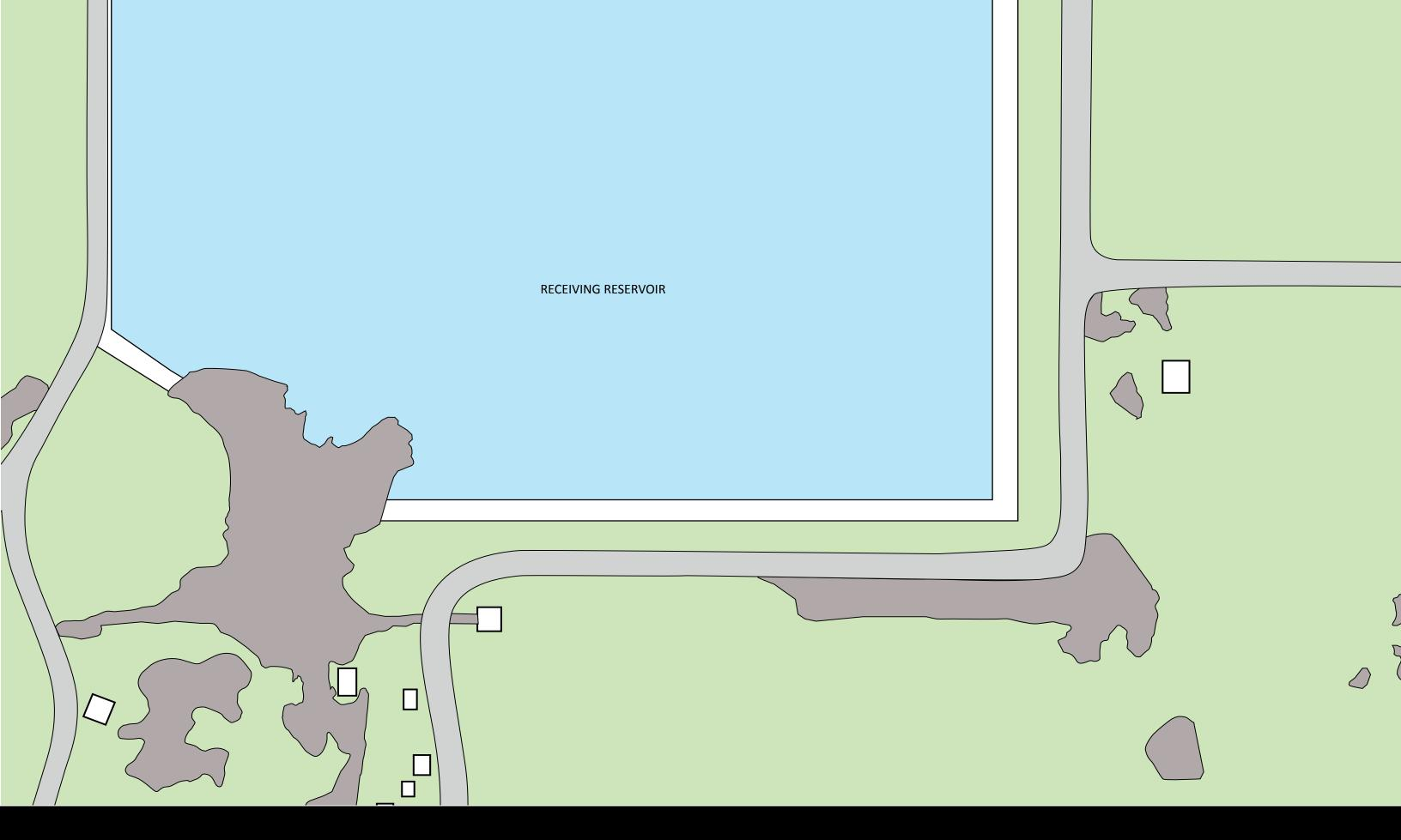


Location Plan


History



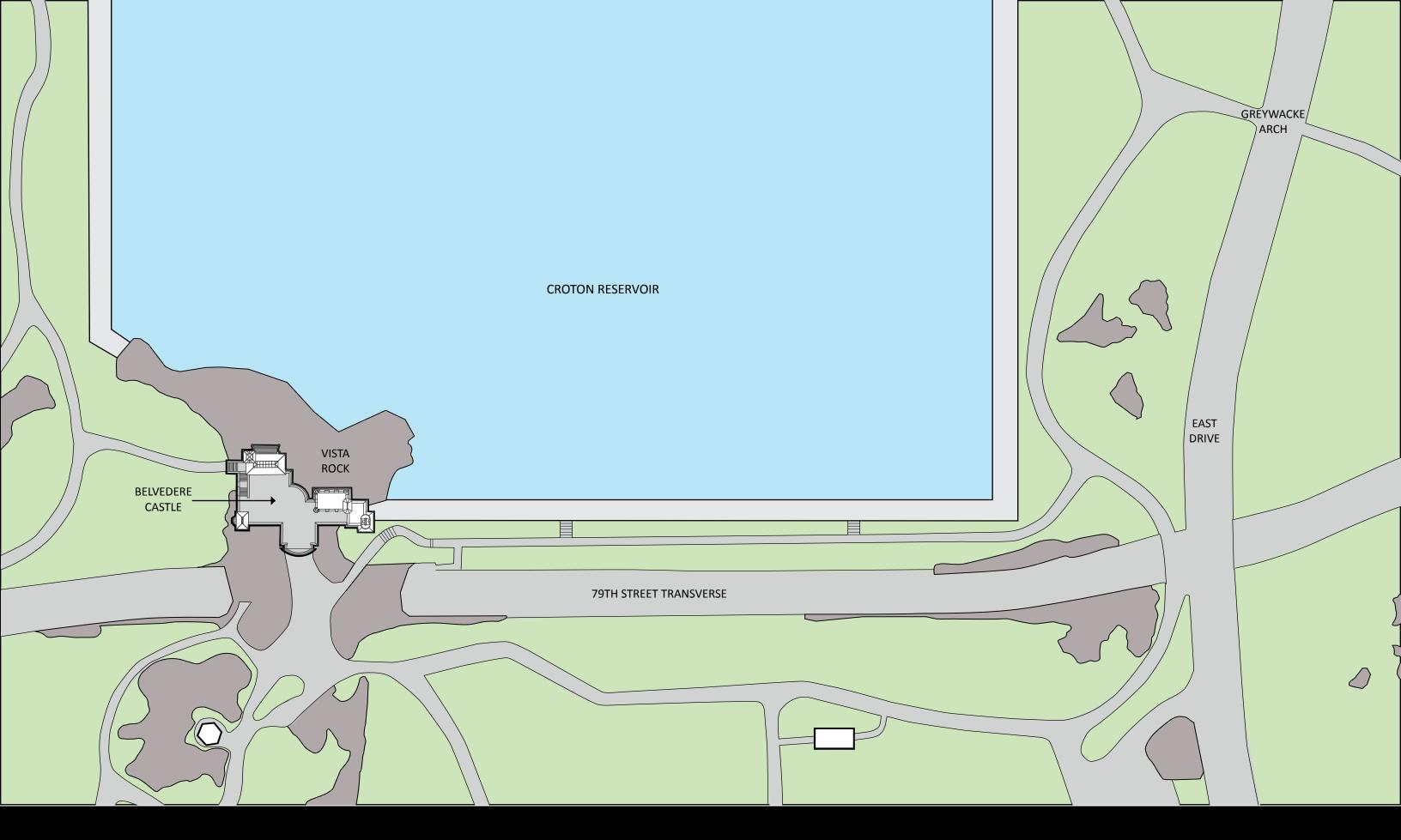
Croton Receiving Reservoir, 1842




1850



Original Design







Modified design, constructed in 1871






The Belvedere, c. 1900



The Belvedere and the Reservoir



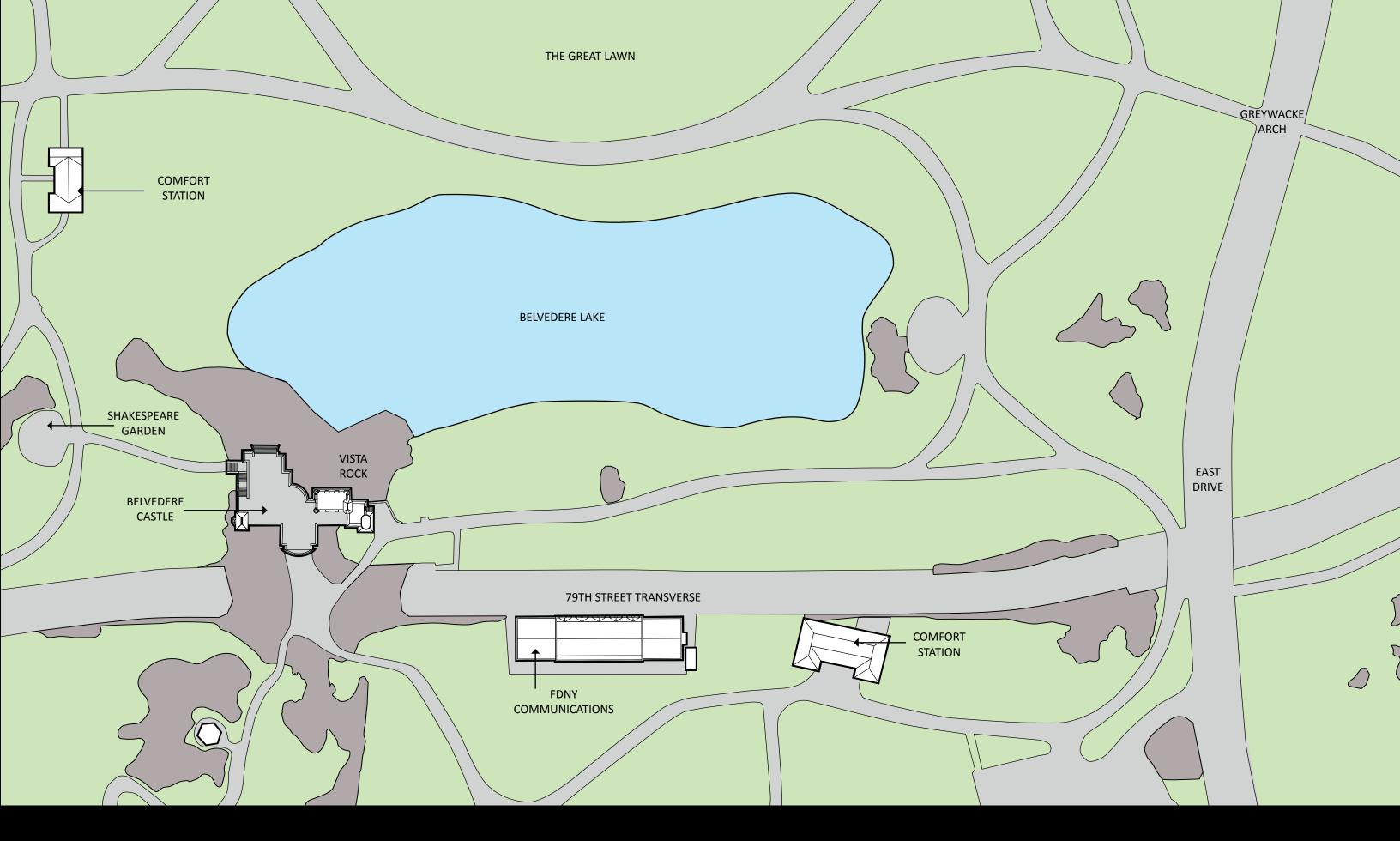
Belvedere Castle




Belvedere Castle, after 1919




Reservoir and Belvedere, 1931



1934



Belvedere Castle, 1936




Belvedere Castle, 1980




Belvedere Castle, 1983

Existing Conditions















Inside castle, looking North












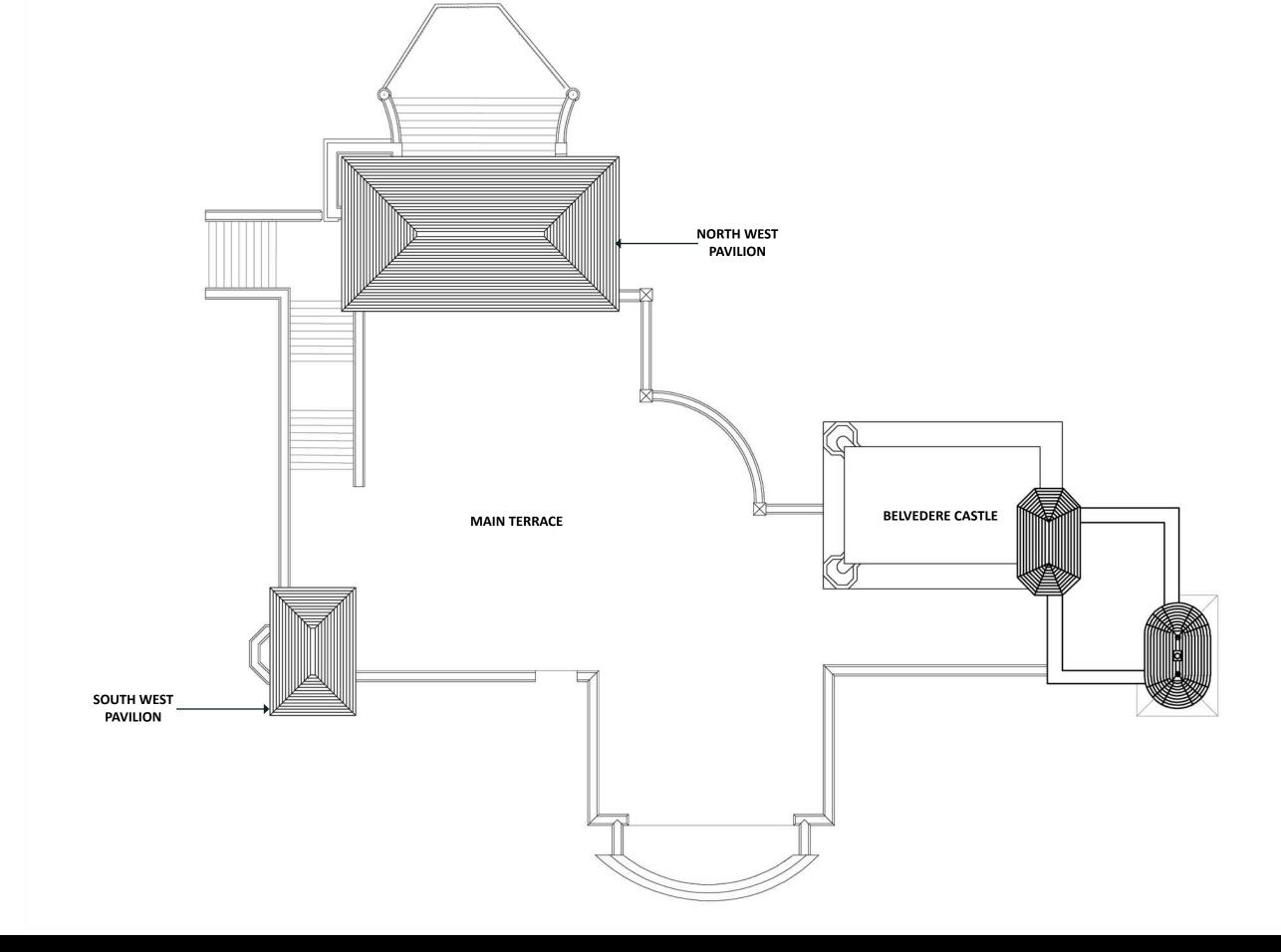









Belvedere Restoration



Existing Plan

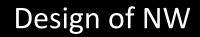


در د هوره رز های و تاکن د و و بالان از الزار و بالای و در در د

FRONT ELEVATION

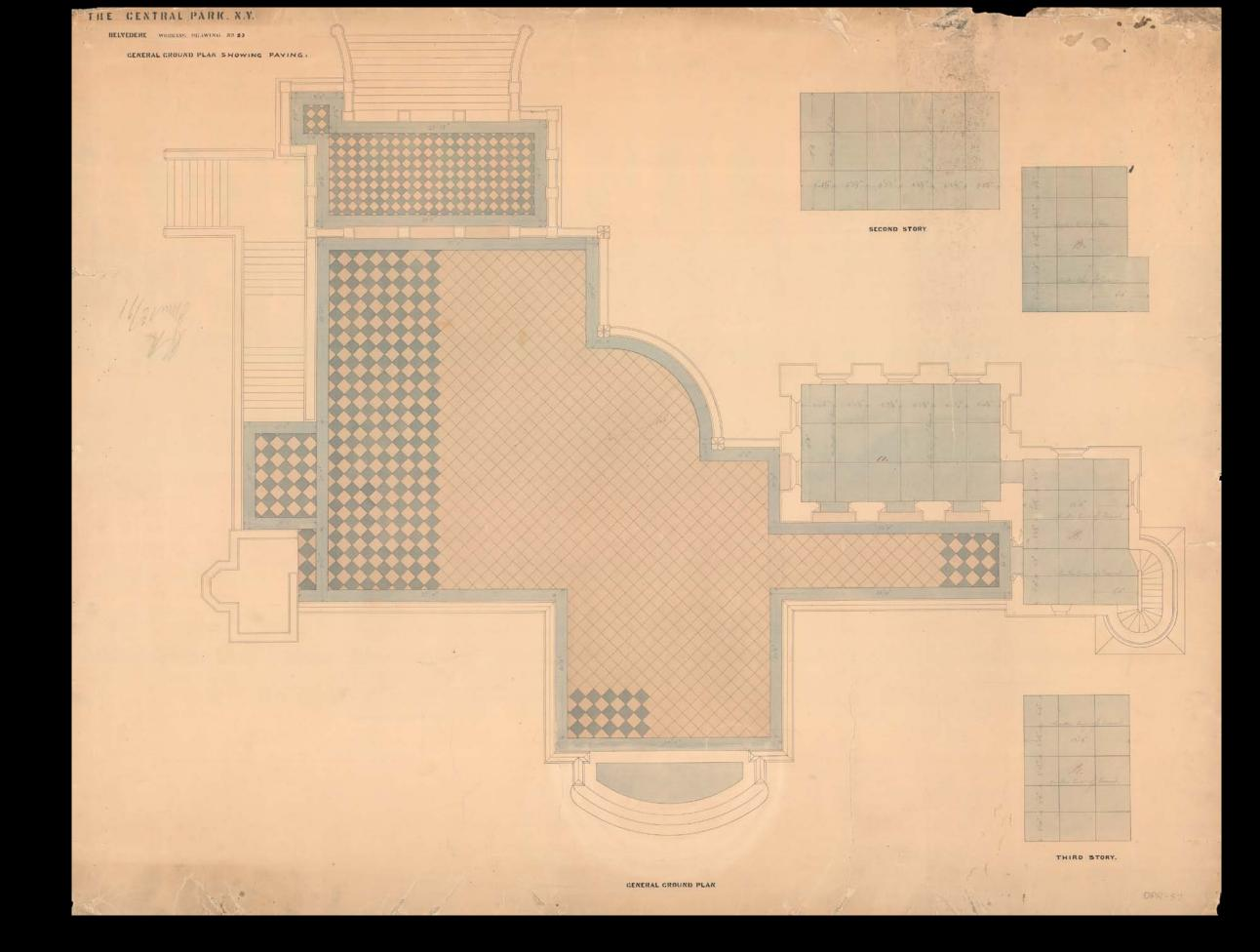
TAKE CARE OF THIS DRAWING AND RETURN TO DEPARTMENT OF PUBLIC PARKS

1

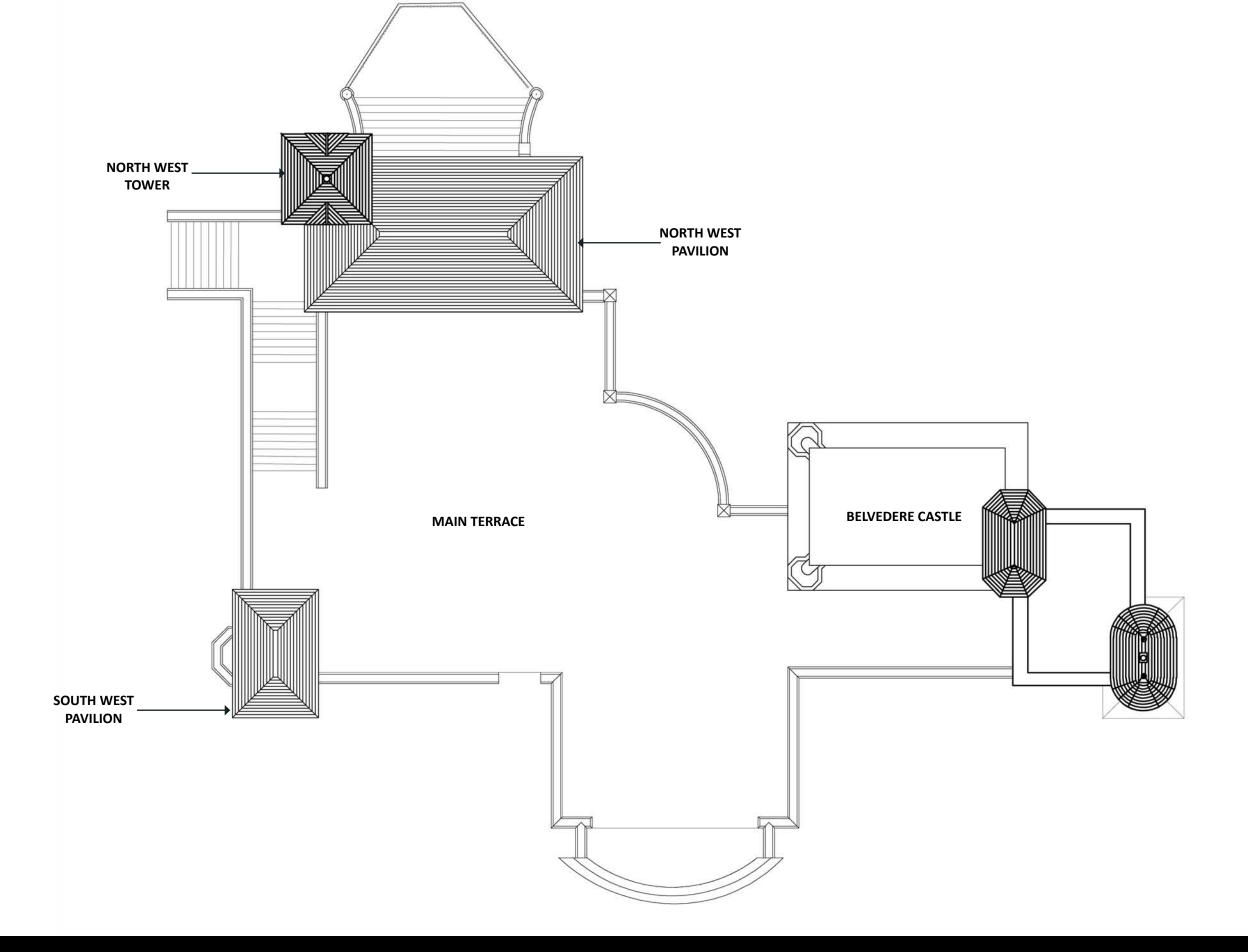




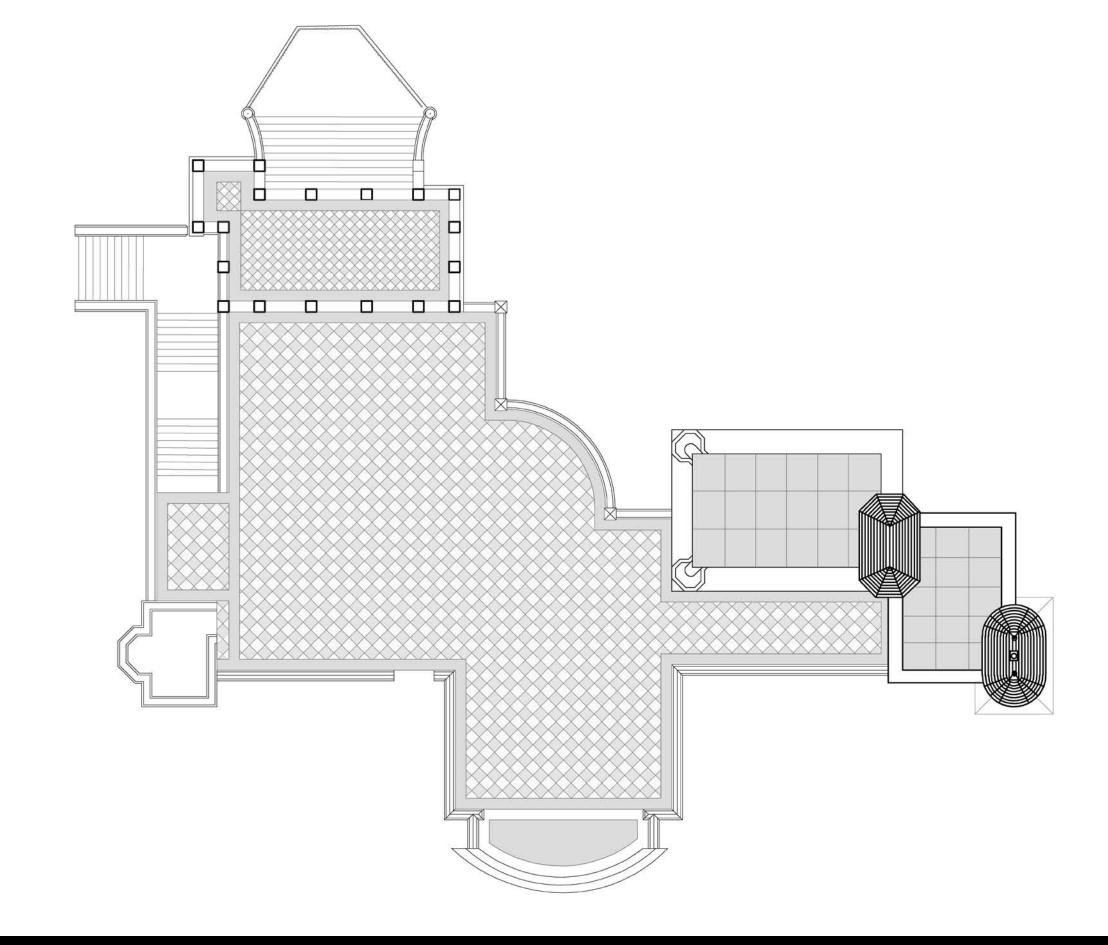
Design of NW pavilion as constructed in 1871



Belvedere Castle




Proposed Plan



Proposed Paving



North facade, existing



North facade, proposed




South facade, existing



South facade, proposed



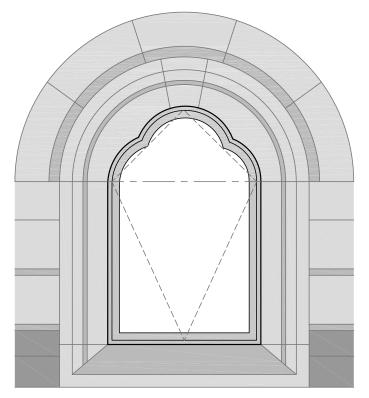




ORIGINAL

1983 - 1995


1996 - TODAY




PROPOSED

Progression of windows, first floor (W1)


p.38





EAST ELEVATION

Building elevations



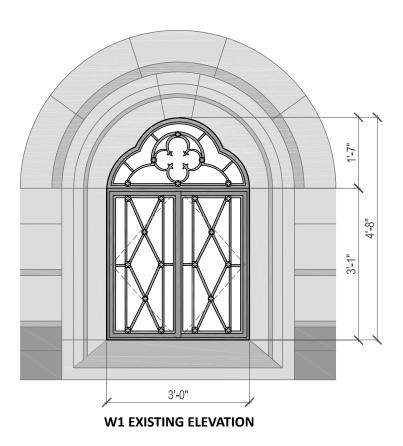


NORTH ELEVATION

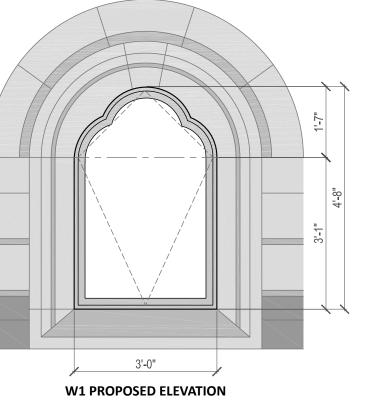
Building elevations



W1 EXISTING WINDOW

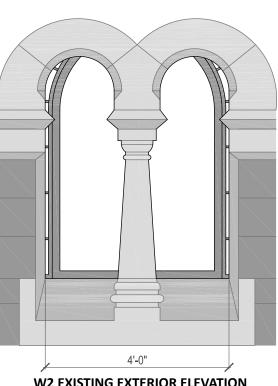


1st floor windows (W1) existing & proposed




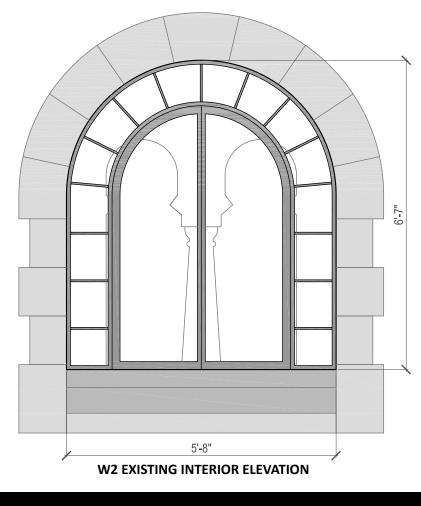


W2 EXISTING EXTERIOR



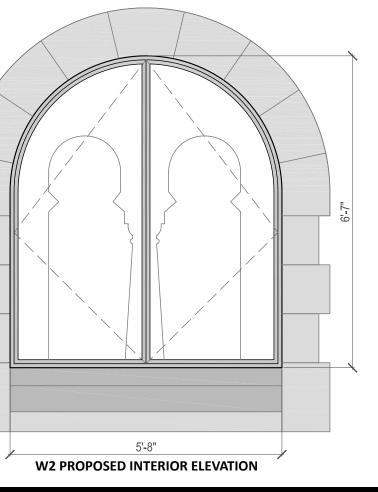




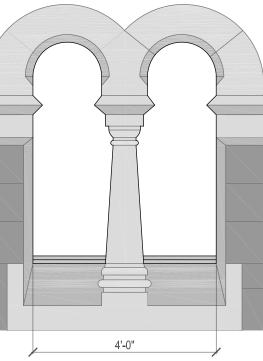


W2 EXISTING INTERIOR

2nd floor windows (W2) existing & proposed



W2 PROPOSED EXTERIOR ELEVATION





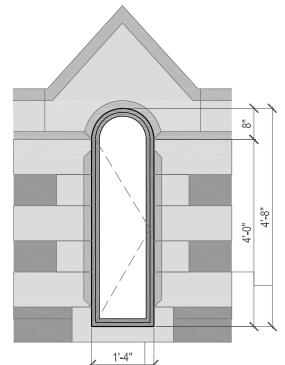
W3 EXISTING



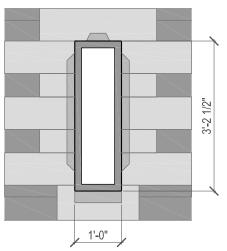
W4 EXISTING



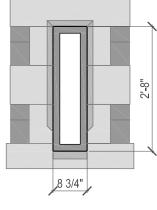
W5 EXISTING



W3 EXISTING ELEVATION

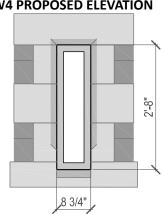


W4 EXISTING ELEVATION



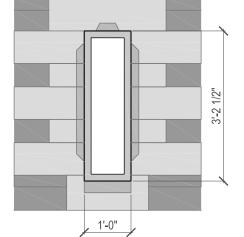
W5 EXISTING ELEVATION

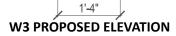
2nd & 3rd floor/tower windows (W3, W4, W5) existing & proposed

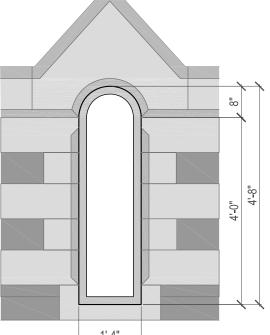


W5 PROPOSED ELEVATION



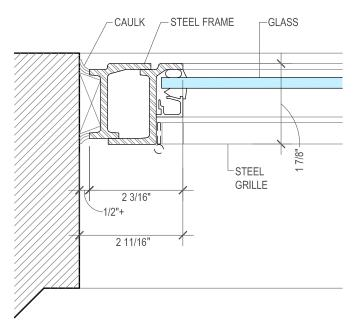


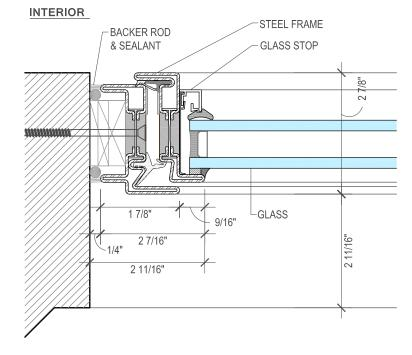






INTERIOR





EXTERIOR

W1 EXISTING JAMB DETAIL

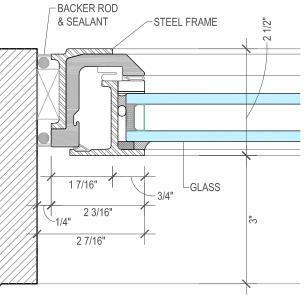
EXTERIOR

REILLY'S THERMALLY BROKEN STEEL JAMB DETAIL





INTERIOR

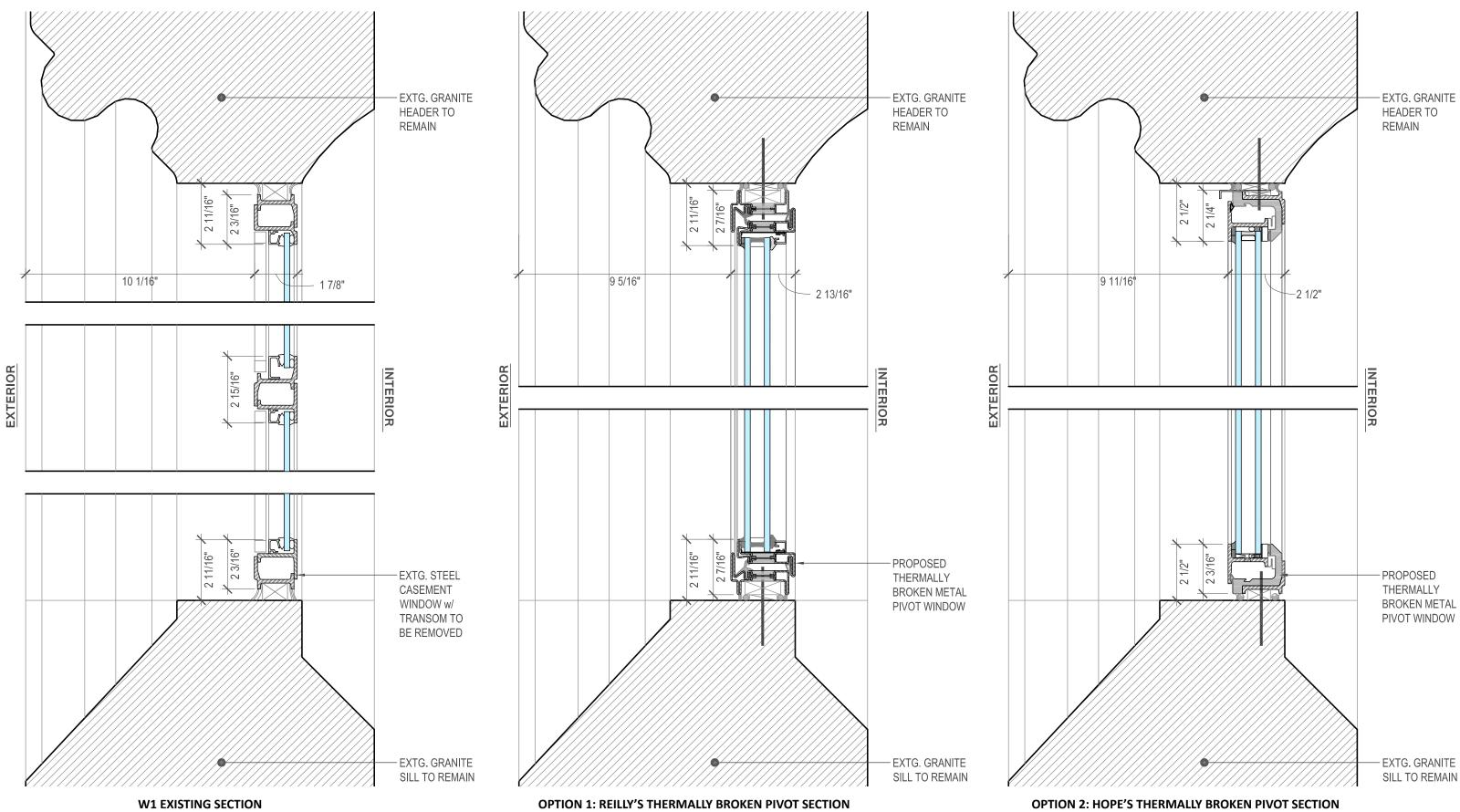


EXTERIOR

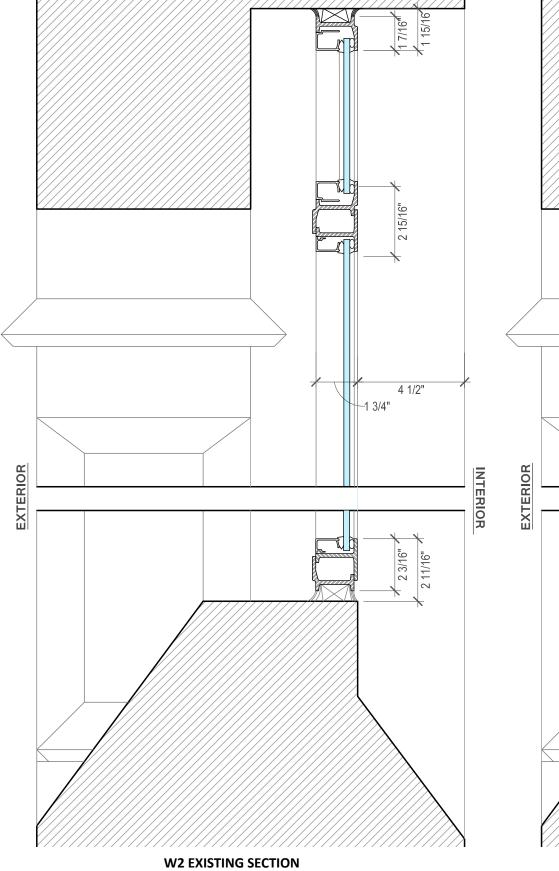
HOPE'S THERMALLY BROKEN STEEL JAMB DETAIL

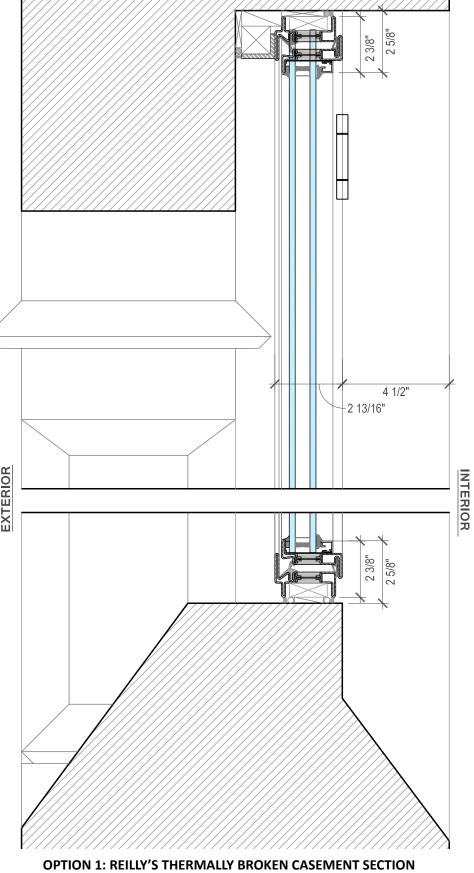
W1 jamb detail analysis

p.44

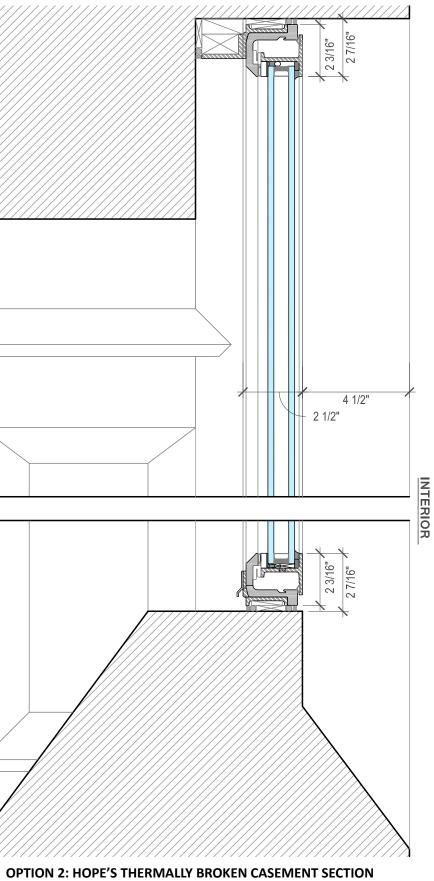


W1 existing & proposed sections



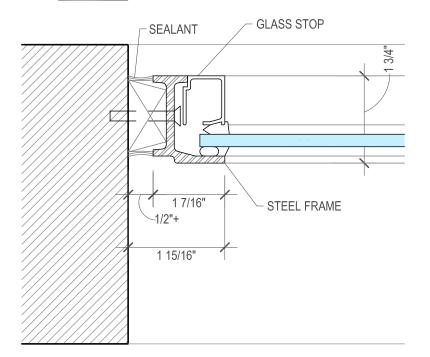


EXTERIOR



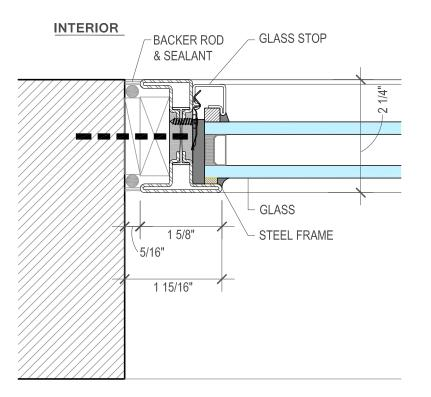
W2 existing & proposed sections

INTERIOR



EXTERIOR

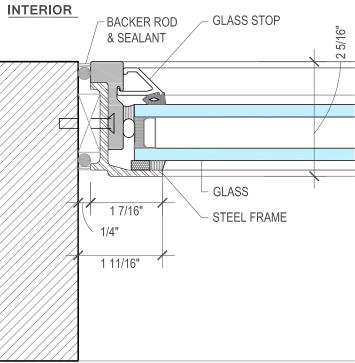
TYPICAL EXISTING FIXED WINDOW JAMB



EXTERIOR

REILLY'S THERMALLY BROKEN FIXED JAMB DETAIL

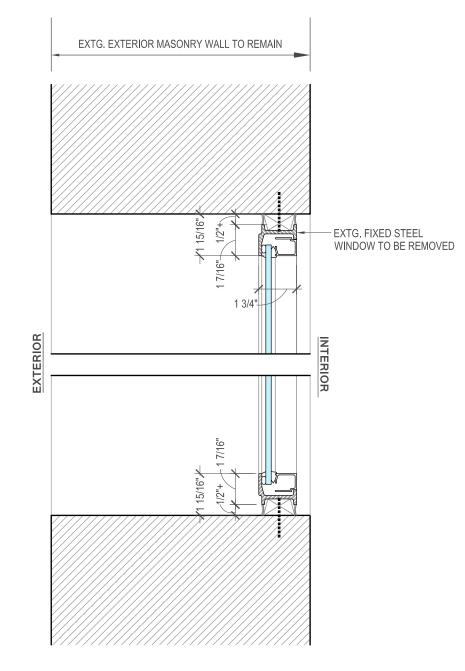




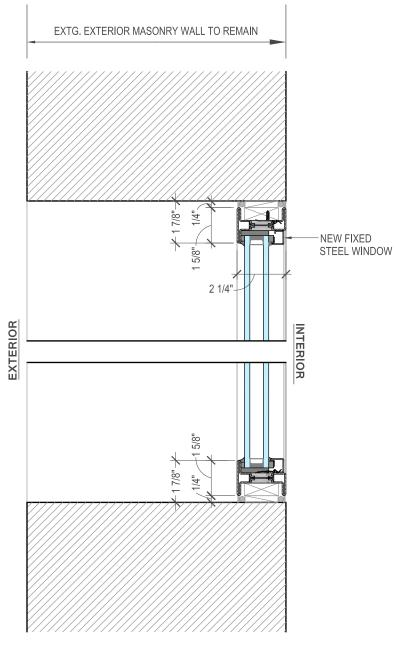
EXTERIOR

HOPE'S THERMALLY BROKEN FIXED JAMB DETAIL

Typical fixed window jamb detail analysis



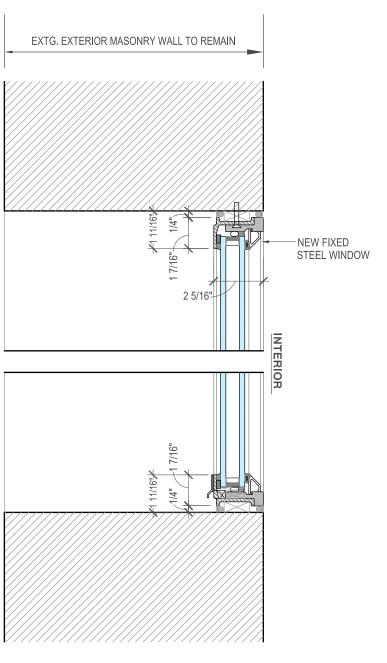
TYPICAL EXISTING FIXED WINDOW SECTION



OPTION 1: REILLY'S THERMALLY BROKEN FIXED SECTION

EXTERIOR

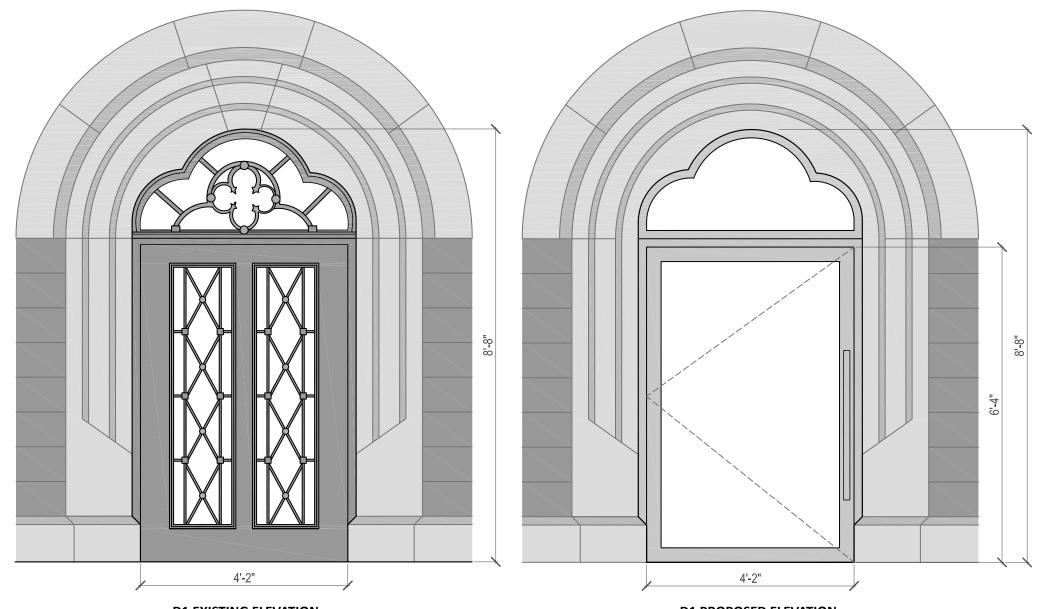
Typical fixed window existing & proposed sections



OPTION 2: HOPE'S THERMALLY BROKEN FIXED SECTION




D1 EXISTING

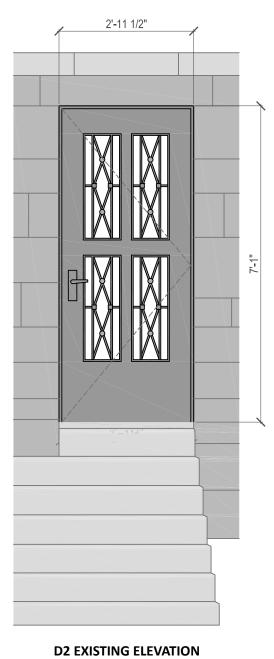


D1 EXISTING ELEVATION

D1 PROPOSED ELEVATION

1st floor doors (D1) existing & proposed



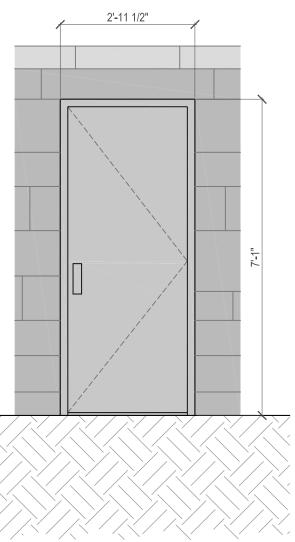




D2 EXISTING

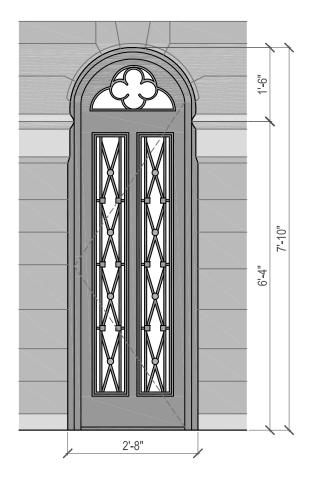
Basement door (D2) existing & proposed

D2 PROPOSED ELEVATION

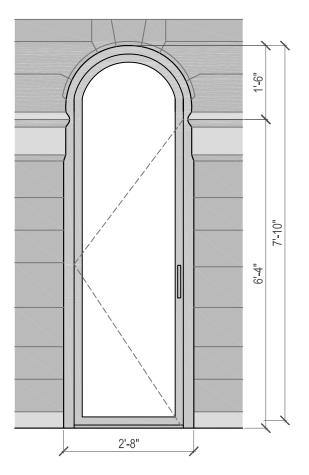




D3 EXISTING

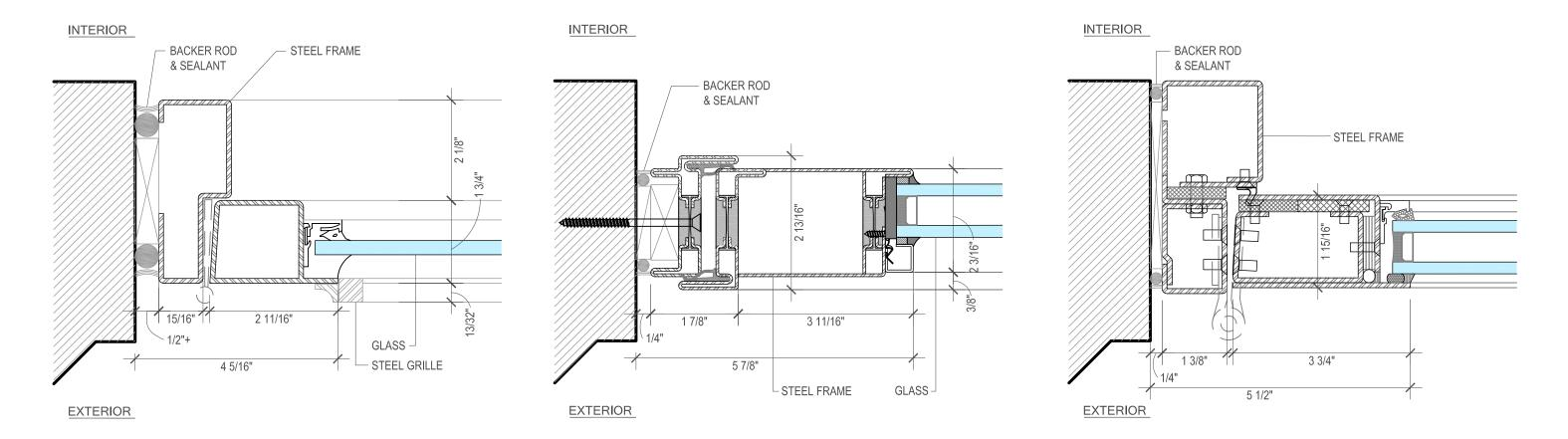


D3 EXISTING ELEVATION



D3 PROPOSED ELEVATION

2nd floor terrace door (D3) existing & proposed



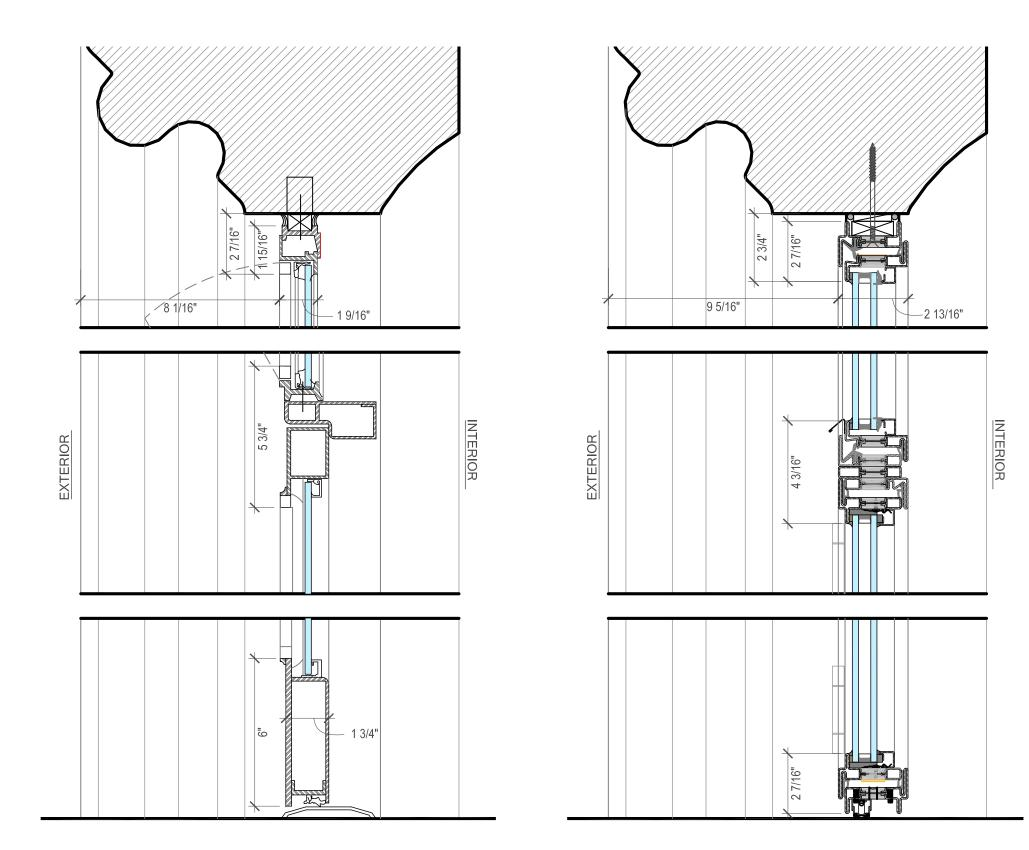
D1 EXISTING JAMB DETAIL

REILLY'S THERMALLY BROKEN DOOR JAMB DETAIL

HOPE'S THERMALLY BROKEN DOOR JAMB DETAIL

D1 jamb detail analysis

p.52

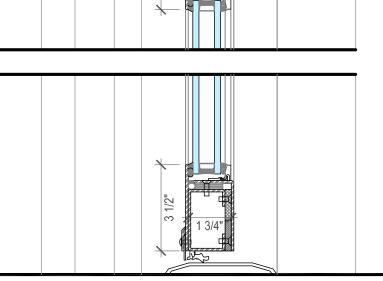


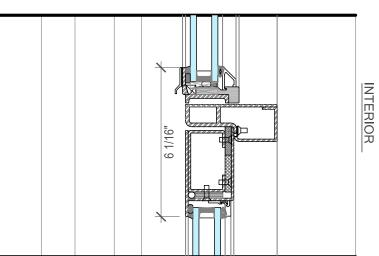
OPTION 1: REILLY'S THERMALLY BROKEN DOOR SECTION

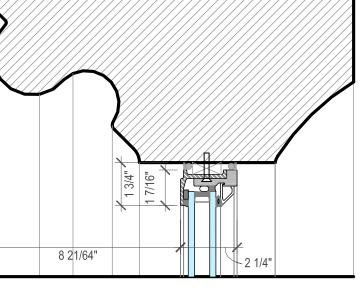
EXTERIOR

p.53

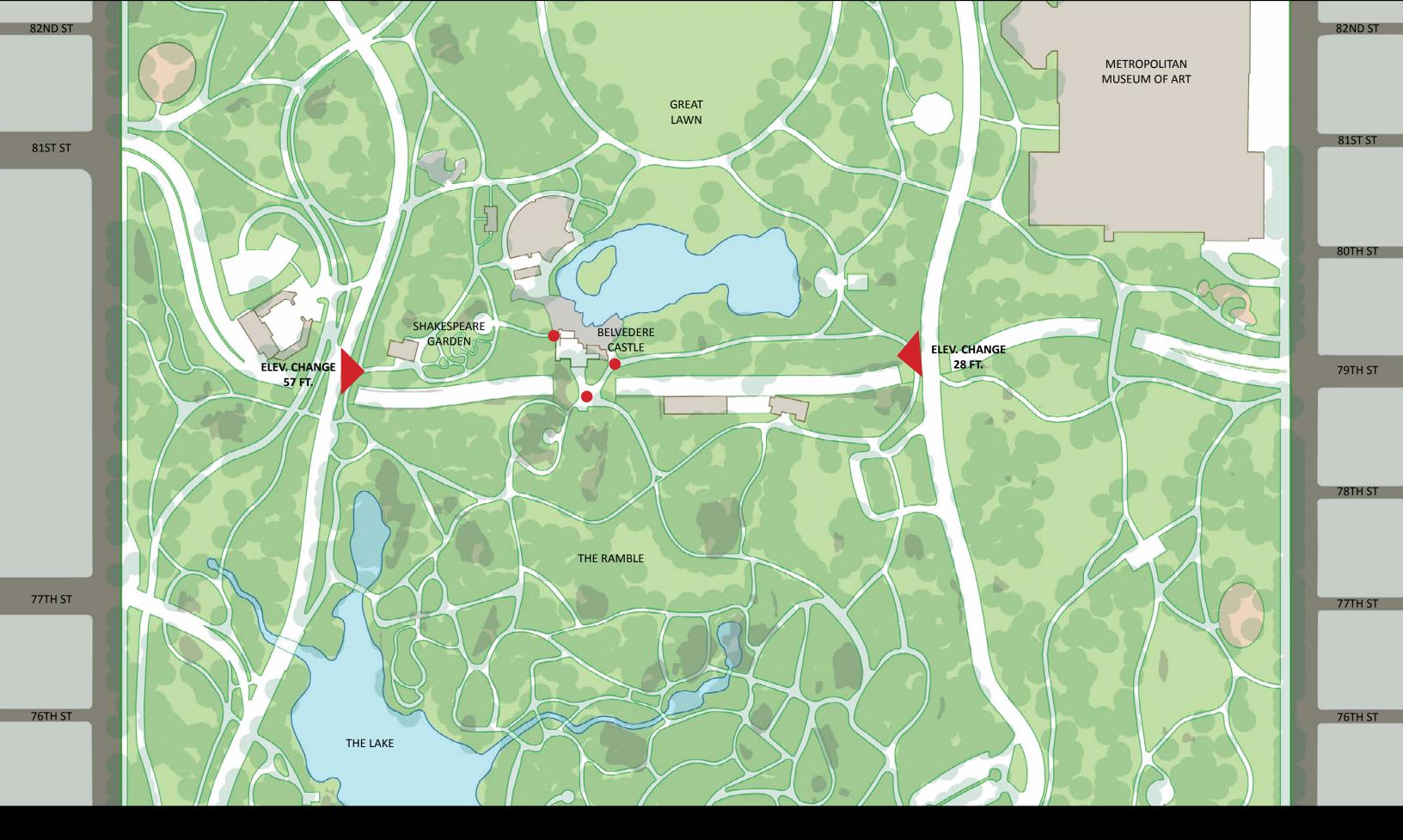
OPTION 2: HOPE'S THERMALLY BROKEN DOOR SECTION



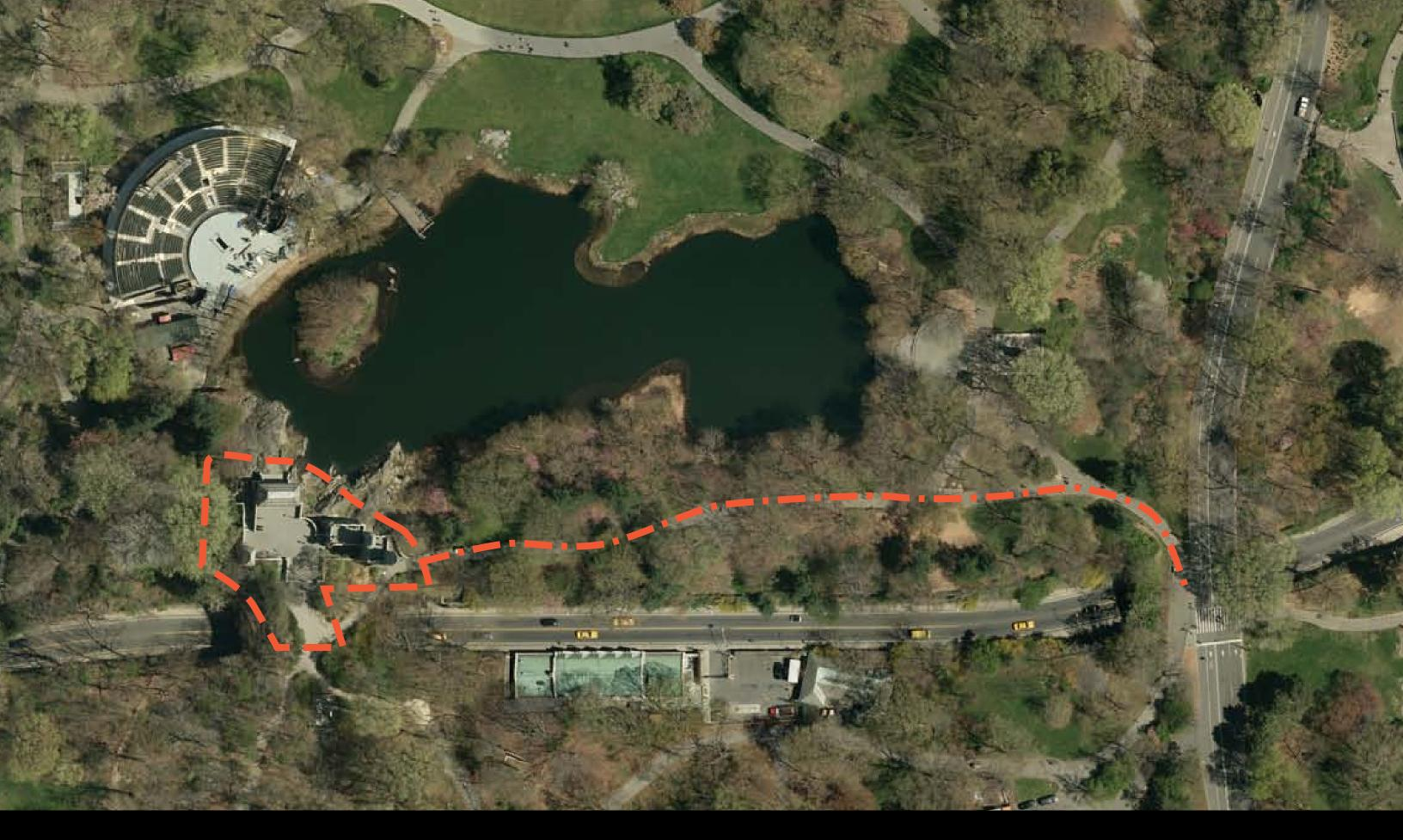




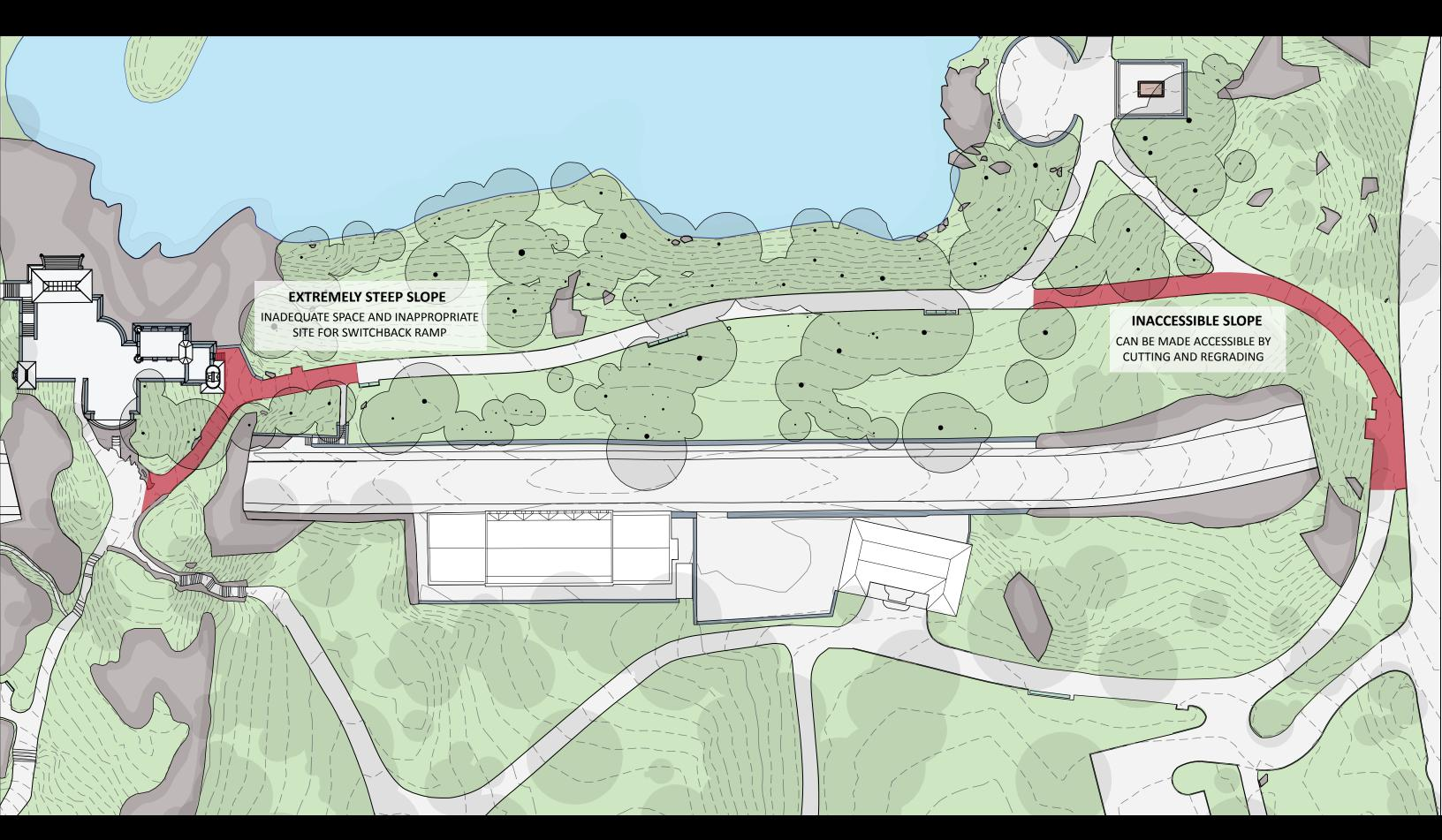
Belvedere Access



Access points to the Belvedere



Project limits



Inaccessible slopes
















Ramp to main plaza

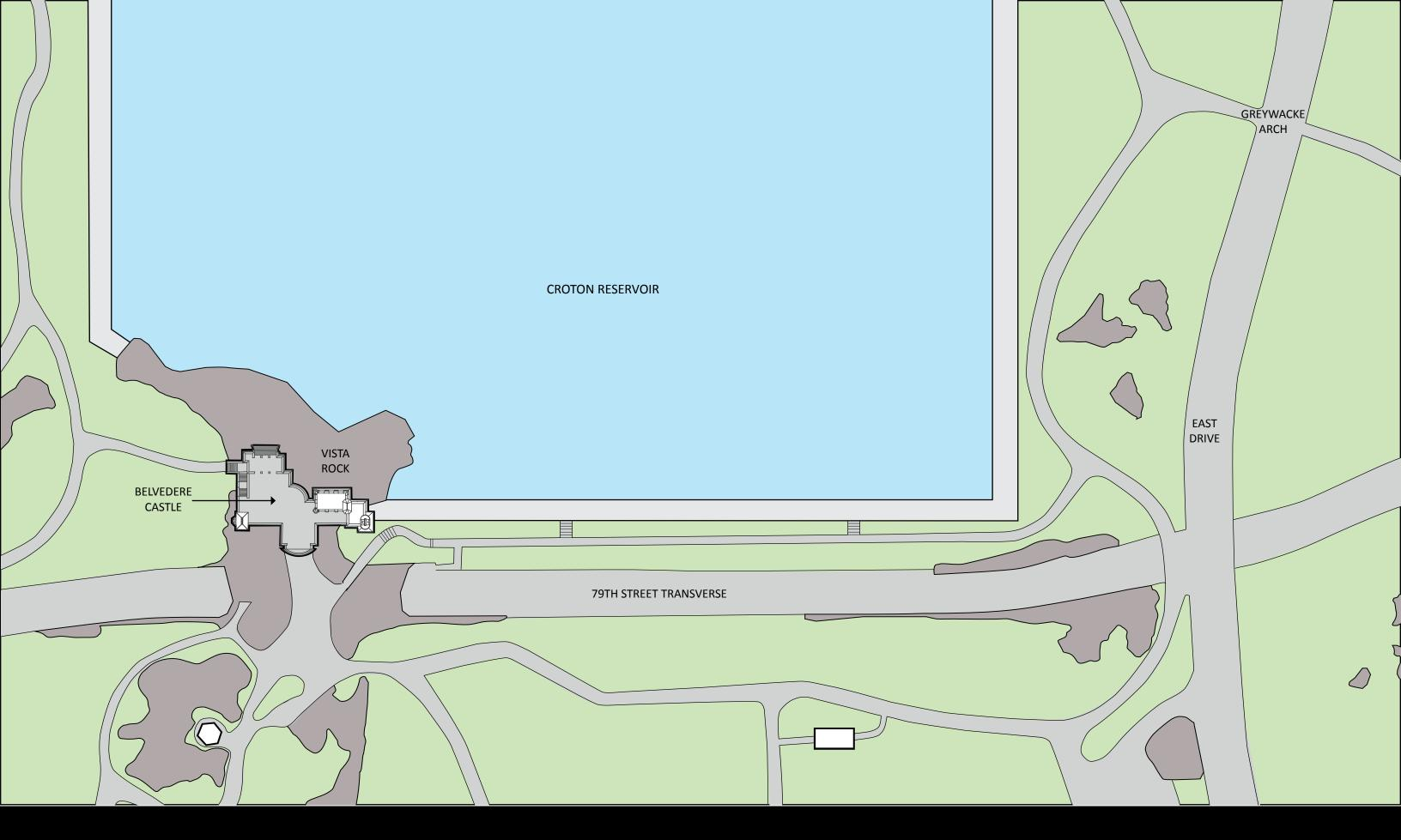


View from NW pavilion




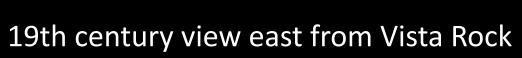
View north, 19th century

p.66











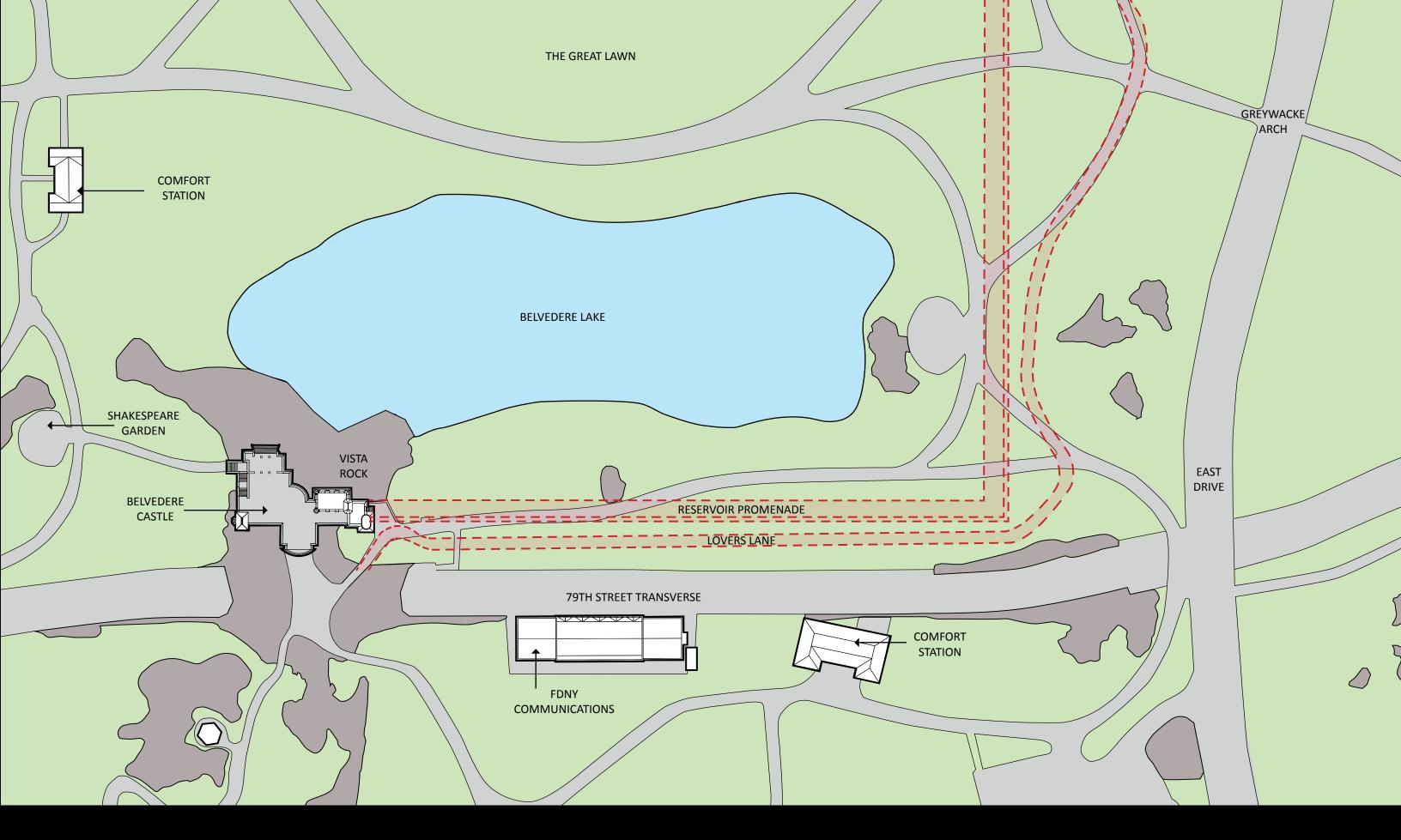
Lovers' Lane



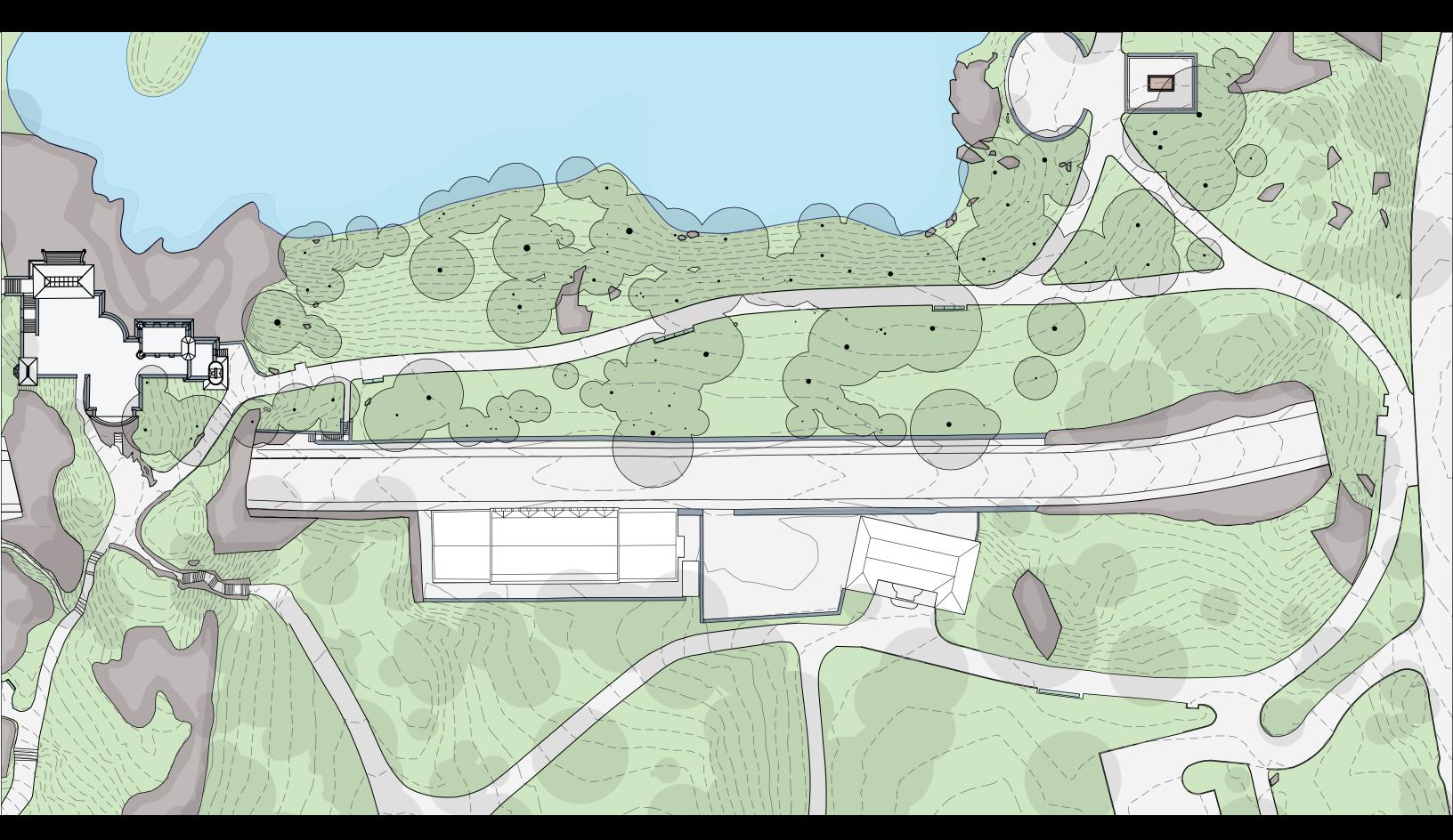
Original approach to Belvedere from east side



View east across Reservoir from Belvedere



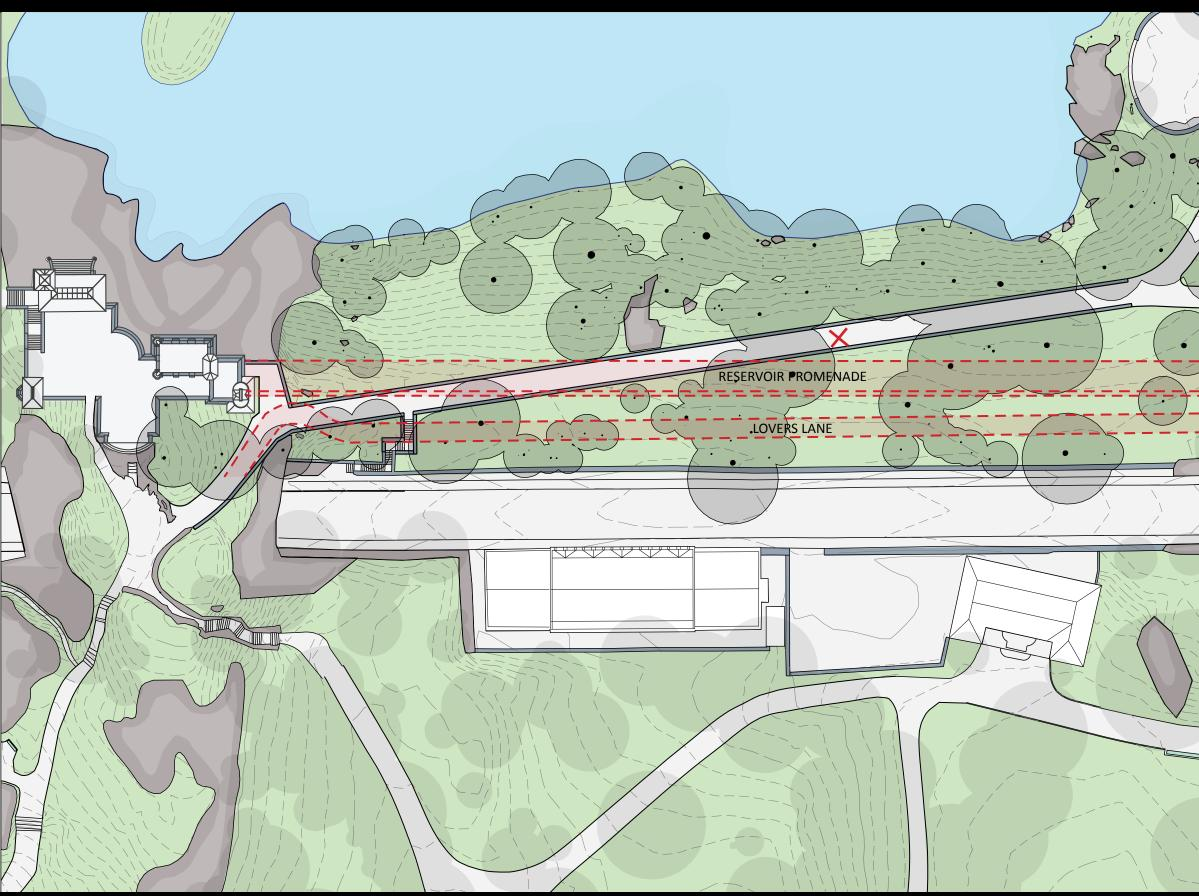
1934





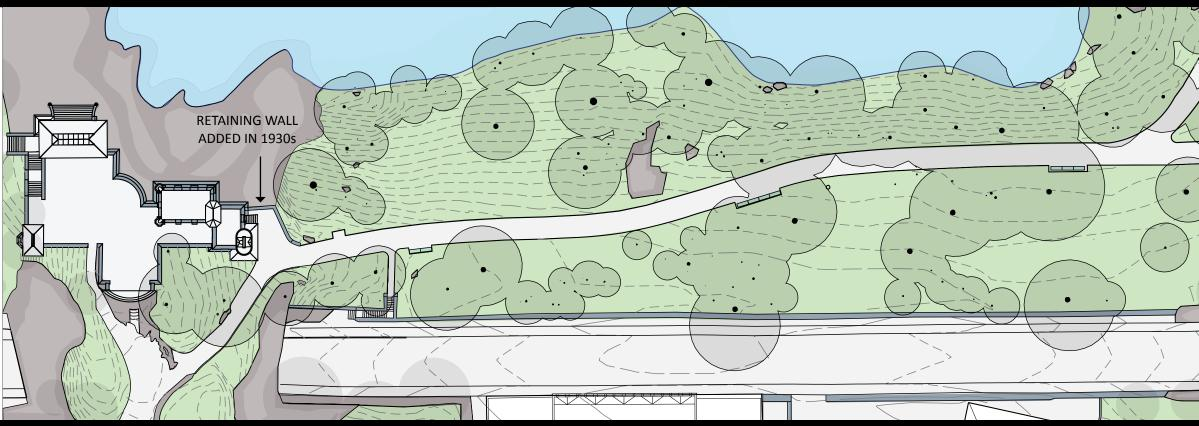


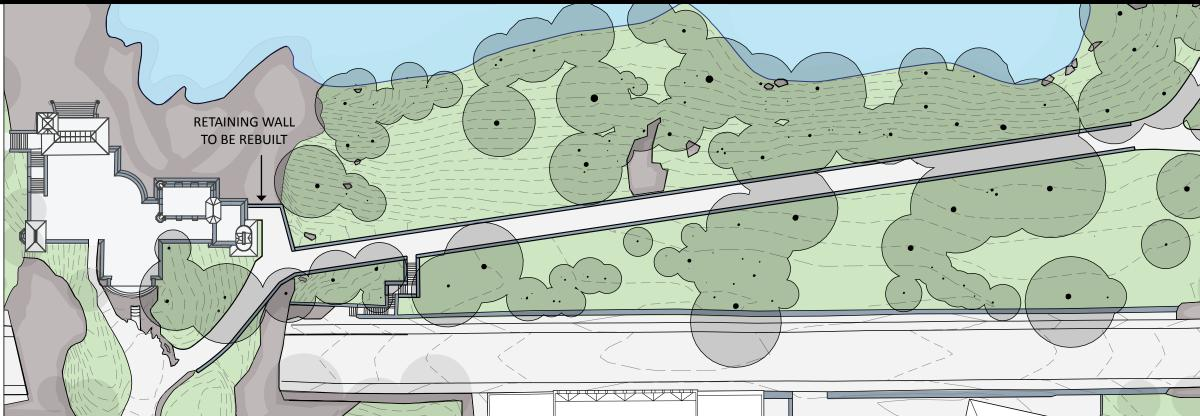
2017 with 1871 overlay



D 90 × R 0 2 N N

Proposed with 1871 overlay





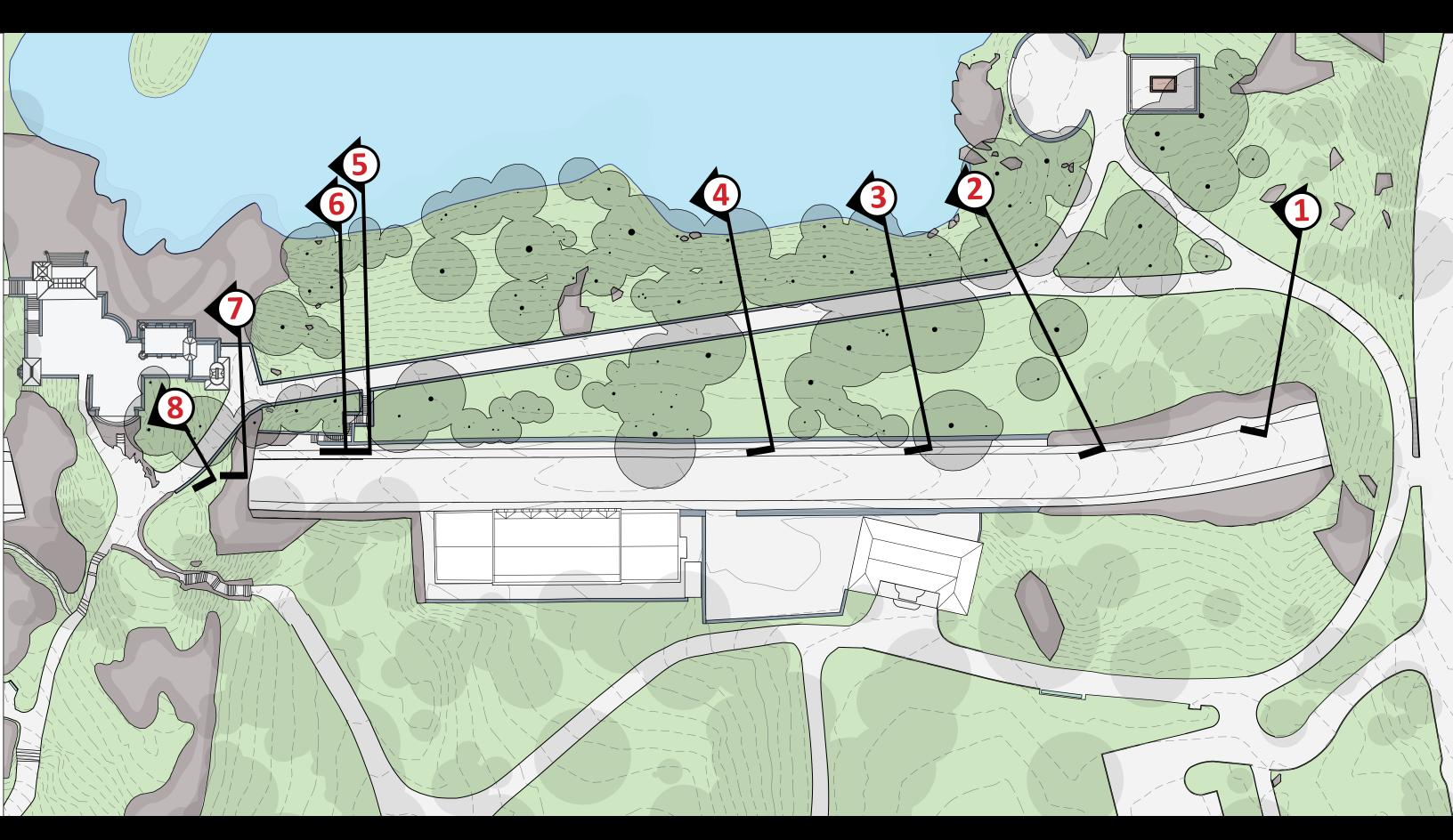


Existing and proposed paths





Retaining wall added 1930s



Key Plan: Path Sections






















Section 5



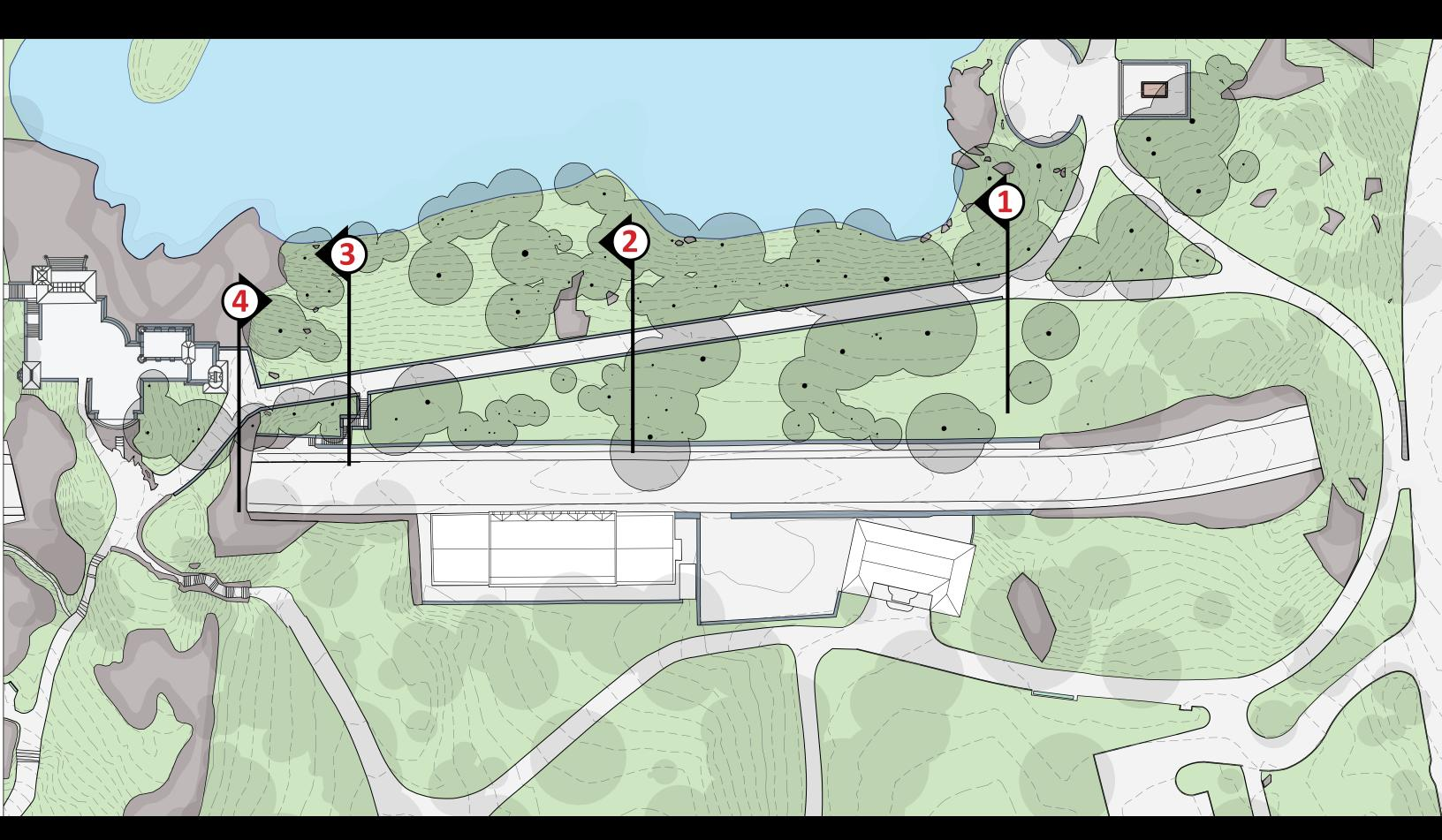
Section 6







Section 8



Key Plan: Belvedere access views



View 1: Belvedere access from path intersection, existing



View 1: Belvedere access from path intersection, proposed



View 2: Belvedere access midway, existing grade



View 2: Belvedere access midway, proposed grade (+8')




View 2: Belvedere access midway, proposed



View 3: Approaching the Belvedere, existing grade



View 3: Approaching the Belvedere, proposed grade (+10')



View 3: Approaching the Belvedere, proposed



View 4: Looking back from the Belvedere, existing grade



View 4: Looking back from the Belvedere, proposed grade (+6')



View 4: Looking back from the Belvedere, proposed



Proposed Grade Change at Basement Entrance



Key Plan: Park Views







View 1: From King Jagiello Monument, existing and proposed





View 2: From the Great Lawn, existing and proposed





The Belvedere Today and in 1880